SHRI SHIVAJI EUCATION SOCIETY, AMRAVATI's

SHRI SHIVAJI COLLEGE OF PHYSICAL EDUCATION, AMRAVATI (MS)

Affiliated with Sant Gadge Baba Amravati University, Amravati (MS)

College website Link http://shivajibpedamt.org/

Library BlogSpot Link

https://libraryshivajiphyedu.blogspot.com/

Criteria 4 – Infrastructure and Learning Resources

Key Indicator – 4.1 Physical Facilities (30)

Criteria 4 – Infrastructure and Learning Resources

Key Indicator – 4.1 Physical Facilities (30)

4.1.1 - The institution has adequate facilities for Teaching- Learning. viz., classrooms, laboratories, sports field, fitness center, equipment, computing facilities, sports complex, etc. for the various programme offered

Response. YES

Upload document name

Geo-Tag Photo

INDEX

Sr.	Document name	Document Description	Page
No			No
1	Physical Campus List	Physical Falsities List	3
2	Physical Campus List	Outdoors Facilities & Indoor Games List	4
3	Geo-tag Photo	Geo-tag Photo in Physical Facility	5-30

Shri Shivaji College of Physical Education, Amravati Physical Facility List

Shri Shivaji College of Physical Education, Amravati Physical Facilities

The college has well constructed buildings. A huge play ground with 400 m. standard athletic track.

The college is enriched with 6.662 acres / 26963.18 sq.m. of total area with 4496.85 sq.m. built up area.

- The physical facilities are as follows:
- 1) Administrative building.
- 2) A multipurpose Hall for conducting various activities with a seating capacity of around 250

persons.

- 3) Staff room for teachers.
- 4) 6 Classroom are available with LCD Projector
- 5) Computer Lab with 10 Computers having high speed broadband internet connectivity
- 6) Also available of computers for office used students used, library used and for research centre.
- 7) Internet Quality Assurance Cell (IQAC)
- 8) Conference room with LCD Projector system
- 9) Seminar Hall with LCD Projector system
- 10) Separate Knowledge Resource Center (Library) building.
- 11) Separate changing room (Boys & Girls)
- 12) Sanitary & Toilets
- 13) Store room (Sports equipments)
- 14) Flag Hosting platform
- 15) Separate office (Administrative purpose)
- 16) Parking
- 17) Boys & Girls Hostel
- 18) Canteen

e of mravati

PRINCIPAL Shri Shivaji College ot Physical Education.Amravati

Shri Shivaji College of Physical Education, Amravati Physical Facility List Outdoors Facilities & Indoor Games List

Shri Shivaji College of Physical Education, Amravati **Outdoor Facilities** 1) Kabaddi ground 2) Basketball court 3) Cricket ground with NET facilities. 4) Volleyball ground 5) Football ground 6) Kho-Kho ground 7) 400 m. standard athletic track 8) Long jump pit 9) Shot-put sector 10) Javelin sector 11) Discuss sector 12) Handball ground 13) Hockey ground 14) Baseball & Softball ground 15) Tennikoit ground 16) Ball Badminton court Indoor Games 1) Gymnastics Hall 2) Badminton Hall 3) Judo Hall 4) Yoga Hall 5) Malkhamb 6) Health Centre 7) Table Tennis 8) Health Centre 9) Boys Hostel 10) Girls Hostel 11) Taekwondo

12) Shooting range

Laboratory available in Institution

1) Computer Laboratory

- 2) Anatomy & Physiology Laboratory
- 3) Soprts Science Laboratory
- 4) Psychological Laboratory
- 5) ICT Laboratory

DE OF mravat

ma

PRINCIPAL Shri Shivaji College of Physical Education.Amravati Criteria IV – Infrastructure **Administrative Building** The state of the AND SALE AND ADD. AND ADD. A MARINE MAL ARRES nn STUDIO SHARMA **College Entrance 1st** GPS Map Camera Amravati, Maharashtra, India Panchwati squre, WQRC+G2X, Morshi Rd, Paranjpe Colony, Amravati, Maharashtra 444603, India Lat 20.941605° Long 77.770155° 15/12/22 03:21 PM





College Entrance Gate 3rd



Dr. Anjali Thakare (Principal Office)



Criteria IV – Infrastructure

TEACHER STAFF ROOM



Panchwati squre, WQRC+G2X, Morshi Rd, Paranjpe Colony, Amrav. Maharashtra 444603, India Lat 20.941605° Long 77.770155° 15/12/22 11:37 AM

ADMINISTRATIVE OFFICE



Criteria IV – Infrastructur

HEAD CLERK ADMINISTRATIVE OFFICE



SR. CLERK ADMINISTRATIVE OFFICE



SR. CLERK ADMINISTRATIVE OFFICE



JR. CLERK ADMINISTRATIVE OFFICE



Criteria IV – Infrastructure

TECHNICAL STAFF ADMINISTRATIVE OFFICE





ICT CLASSROOM





ICT CLASSROOM





IC



Criteria IV – Infrastructure and Lea

EXAM HALL



EXAM HALL



CLASSROOM



COMPUTER LAB





Criteria IV – Infrastructure and LIBRARY COMPUTER LAB



LIBRARY COMPUTER LAB



LIBRARY BUILDING FRONT SIDE



LIBRARY BUILDING BACK SIDE



LIBRARY STACK ROOM





Shivaji ground behind Panjabrao Deshmukh bank Panchavati Squre, WQRC+Q42, Paranjpe Colony, Amravati, Maharashtra 444603, India Lat 20.941626° Long 77.770182° 15/12/22 11:59 AM GMT +05:30 Criteria IV – Infrastructure and L

Assistant Librarian Cabin



LIBRARY ISSUE COUNTER



LIBRARY READING ROOM (1ST)







LIBRARY READING ROOM (2nd)

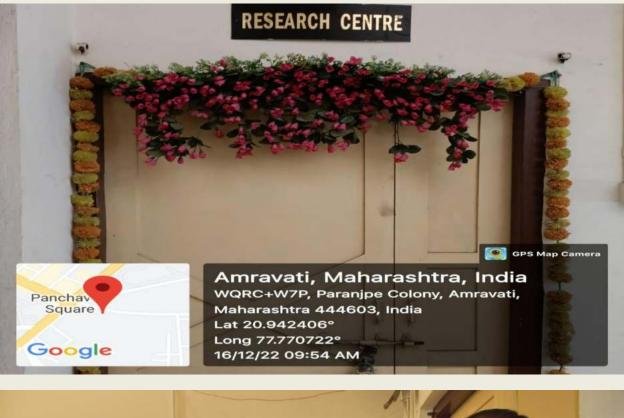


IQAC CELL



Criteria IV – Infrastructure and L

RESEARCH CENTER





Google

CONFERENCE ROOM WITH LCD





Long 77.770355° 02/03/22 12:18 PM



SEMINAR ROOM WITH LCD PROJECTOR





BOY'S COMMON ROOM



Amravati, Maharashtra, India Panchavti, RTO Office Rd, Upper Wardha Colony, Paranjpe Colony, Amravati, Maharashtra 444603, India Lat 20.941946° Long 77.772922° 14/12/22 12:11 PM

cation Society

GIRLS COMMON ROOM

Amravati, Maharashtra, India WQRC+W7P, Paranjpe Colony, Amravati, Maharashtra 444603, India Lat 20.94231° Long 77.770707° 09/12/22 12:30 PM

GPS Map Camera

BOYS TOILET IN COLLEGE



Amravati, Maharashtra, India Shivaji ground behind Panjabrao Deshmukh bank Panchavati Squre, WQRC+Q42, Paranjpe Colony, Amravati, Maharashtra 444603, India Lat 20.941629°

GPS Map Camera

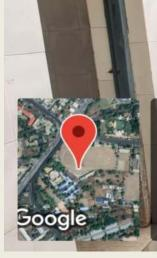
Long 77.770172°

15/12/22 12:16 PM GMT +05:30

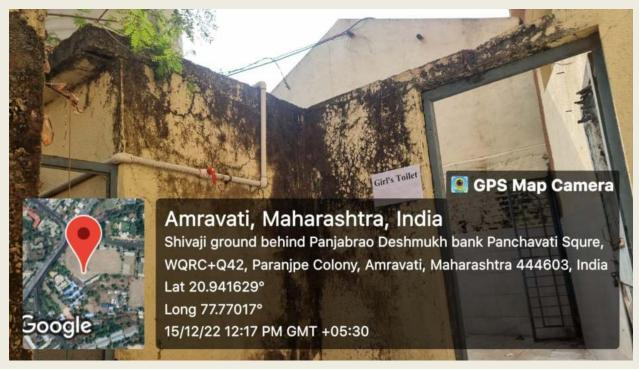


15/12/22 12:15 PM GMT +05:30

GIRLS COMMON ROOM



GPS Map Camera Amravati, Maharashtra, India Shivaji ground behind Panjabrao Deshmukh bank Panchavati Squre, WQRC+Q42, Paranjpe Colony, Amravati, Maharashtra 444603, India Lat 20.941629° Long 77.77017° 15/12/22 12:16 PM GMT +05:30



FLAG HOSTING PLATFORM





BOYS HOSTEL



GIRLS HOSTEL



CANTEEN





GPS Map Camera Amravati, Maharashtra, India WQRC+VJP, Paranjpe Colony, Amravati, Maharashtra 444603, India Lat 20.94246° Long 77.771599°

